# AGENDA LOUDON COUNTY SOLID WASTE DISPOSAL COMMISSION May 15, 2018 6:30 p.m. LOUDON COUNTY COURTHOUSE ANNEX Loudon, Tennessee

- 1. Opening of Meeting, Pledge of Allegiance, Invocation
- 2. Approval of Minutes April 10, 2018
- 3. Items of Public Concern
- 4. Cash Activity Report
- 5. Operations Report
- 6. Trustee Investment Process
- 7. Contract Modification Update
- 8. Poplar Springs Update
- 9. Attorney's Report
- 10. Chairman's Report
- 11. Other Items of Commission's Consideration
- 12. Adjourn

# Loudon County Department of Accounts and Budgets Solid Waste Disposal Fund 207 Monthly Financial Report April 2018

April 2	018		
March 2018 Combined Ending Cash Balance per Monthly Rep	ort	3,599,568.60	
Adjustments:			
March Interest	848.40		
	0.00		
Total Adjustments		848.40	
			2 600 417 00
Adjusted March 2018 Combined Ending Balance	per Loudon Co Trus	tee _	3,600,417.00
Solid Waste Disposal Commission Operating Fund			
Operating Fund Ending Balance March 2018		3,401,693.91	
Cash Receipts:			
Trustee's Collections - Prior Year	0		
Surcharge - Host Fees (Mar 2018)	12,629.24		
Surcharge - Security Fees (Mar 2018)	15,786.55		
Investment Income	2,461.03		
Total Monthly Revenue		30,876.82	
Cash Disbursements:			
Board & Committee Members Fees	(300.00)		
Social Security	(3.10)		
Employer Medicare	(0.73)		
Audit Services (Mitchell Emert & Hill)	(0.7.5)		
Contracts with Private Agencies (Santek)			
Engineering Services (Santek)			
Contributions (Loudon Utilities - Quarterly)	0.00		
	0.00		
Legal Services (Kennerly Mar 2017)	0.00		
Legal Notices			
Other Contracted Services (Mowing)			
Materials (Reimb Mr. Watkins for certificates)			
Building & Content Insurance			
In-Service/Staff Development	(204.40)		
Trustee's Commission	(284.16)	(587.00)	
Total Cash Disbursements		(587.99)	
Expenditure Credit:		0.00	
Trustee Commission Adjustment		0.00	
<b>Operating Fund Ending Balance April 2018</b>			<u>3,431,982.74</u>
Poplar Springs Subfund			
Poplar Springs Subfund Balance March 2018		198,723.09	
Cash Receipts:		190,723.09	
Cash Neterpts.	0.00		
Total Monthly Revenue	0.00	0.00	
Total Monthly Revenue		0.00	
Cash Disbursements:			
Poplar Springs Legal Services	0.00		
Total Cash Disbursements		0.00	
Poplar Springs Subfund Balance April 2018			<u>198,723.09</u>
TOTAL COMBINED OPERATING AND POPLAR SPRINGS APRIL	2018 BALANCE	=	3,630,705.83
Combined Summary - April 2018			
Beginning Balance			3,600,417.00
Plus Operating Revenue			30,876.82
Less Operating and Poplar Springs Disbursement	S		(587.99)
TOTAL COMBINED BALANCE - APRIL 2018		-	3,630,705.83
TO THE COMPILED DALANCE - AFRIC 2010		=	3,030,703.05

Loudon County Solid Waste Disposal Commission Contract Modification Proposal April 5, 2018

The Loudon County Solid Waste Disposal Commission ("LCSWDC") hereby makes the following proposal to modify the Operation Agreement with Santek Environmental, Inc. ("Santek") dated July 1, 2007, regarding the operation of the Matlock Bend Landfill (the "Contract").

- Contract Extension: The current Contract between LCSWDC and Santek will be extended approximately 5 years and will terminate on 30 June 2032. (AGREED on 1/9/18)
- Maximum Permitted Elevation: Santek will submit a Major Permit Modification to TDEC to reflect a lateral expansion of approximately 26.6 acres (i.e., revised total footprint of 67.2 acres) and a maximum permitted elevation as shown in Santek drawings of 1,125 ft. msl. (AGREED on 1/9/18)
- Maximum Constructed Elevation: Santek will develop a cell construction and grading plan similar to that prepared by Santek and shown in attached Santek drawing titled "REMAINING EXP THRU MOD 4 (1084)\_CAD.pdf" that achieves a maximum constructed elevation of 1,093 ft. msl. (AGREED on 1/9/18)
- **Constructed Footprint**: Santek will modify the proposed constructed footprint shown on the attached Santek drawing titled "*MOD 4 VOL partial closure\_Santek.pdf*" to (approximately) the footprint shown in the attached Geosyntec drawing titled "*Conceptual Closure Layout\_Rev* 1.pdf." In accordance with the referenced "*Conceptual Closure Layout\_Rev* 1.pdf.", Santek will construct but only partially fill (and not close) an 11.1 acre portion of liner near the end of the proposed contract extension. This 11.1 acre area will be used and subsequently closed by LCSWDC.
- Closure Schedule: Santek will develop and present a phased closure schedule that includes a strategy and commitment to have Santek close at its cost approximately 10 to 11 acres every five years for a total of approximately 41.6 acres as shown on the previously referenced Geosyntec drawing titled "Conceptual Closure Layout\_Rev 1.pdf." The phased closure plan will be submitted to TDEC and will be considered a permit condition for the proposed expansion. Following this strategy, at the end of the proposed Contract extension, LCSWDC will only be responsible for the cost to close approximately 11.1 acres. A phased closure schedule will be
- attached to the amended Contract and permit application that will delineate the 11.1 acres of constructed liner area that will be the responsibility of LCSWDC to close at the end of the proposed Contract extension. In the event that areas beyond this 11.1 acre area have received waste during the Contract term but have not yet been closed by Santek under the approved phased closure plan, Santek will provide to LCSWDC the necessary additional funds for LCSWDC to close all such areas that received waste and have not yet been closed. The intent of this provision is to ensure that LCSWDC will not be financially responsible to close any more than 11.1 acres at the conclusion of the extended Contract term.
- Post-closure of Phase I: Santek will maintain financial and compliance responsibility for providing post-closure care to the Phase I portion of the landfill (estimated to be completed in 2029). (AGREED on 1/9/18) Santek will also be responsible for maintenance and compliance responsibility for all other portions of the landfill that are closed during the extended Contract term.
- Host Fee: Commencing in 2027 and continuing for the duration of the extended Contract term, Santek will provide to LCSWDC a Host Fee each month equivalent to the greater of \$1.00 per ton

or 4% of gross revenue from the Landfill. The Host Fee will be used and maintained by LCSWDC at its discretion for LCSWDC operations. (AGREED on 1/9/18)

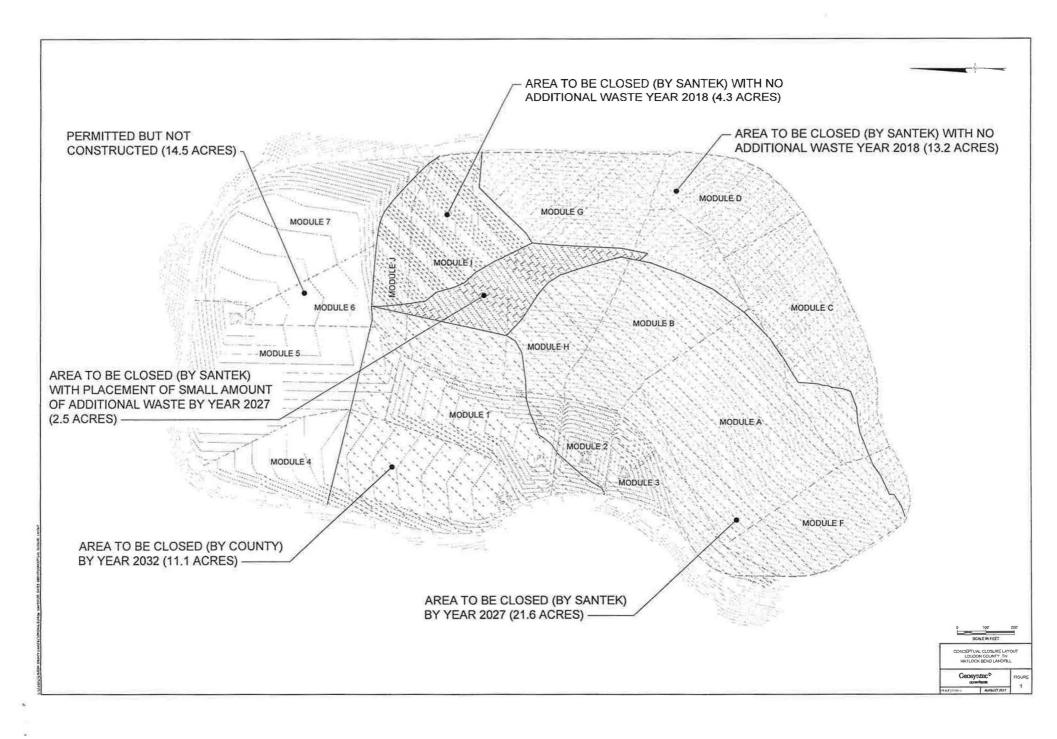
- Security Fee for LCSWDC for C/PCC Liability: Santek will provide to LCSWD a Security Fee each month of \$1.75 per ton of waste to address the LCSWDC's closure and post-closure care (C/PCC) liabilities. The amount of the Security Fee will be provided by Santek and maintained by LCSWDC for the duration of the extended Contract through 2032, but the amount will be adjusted annually based upon the 2 financial objectives set forth directly below.
- Annual Review and Security Fee Adjustment: LCSWDC and Santek will agree to an analysis
  methodology captured in a spreadsheet that will be used to calculate and adjust on an annual
  basis, as needed, the Security Fee to accomplish the following objectives: 1.) LCSWDC will have
  sufficient funds in its Security Fee account to cover its liability for C/PCC costs by the end of the
  current contract in 2027; and 2.) LCSWDC will have \$1.6M remaining in its Security Fee account
  in 2032 after deduction of funds to cover its liability for C/PCC costs.

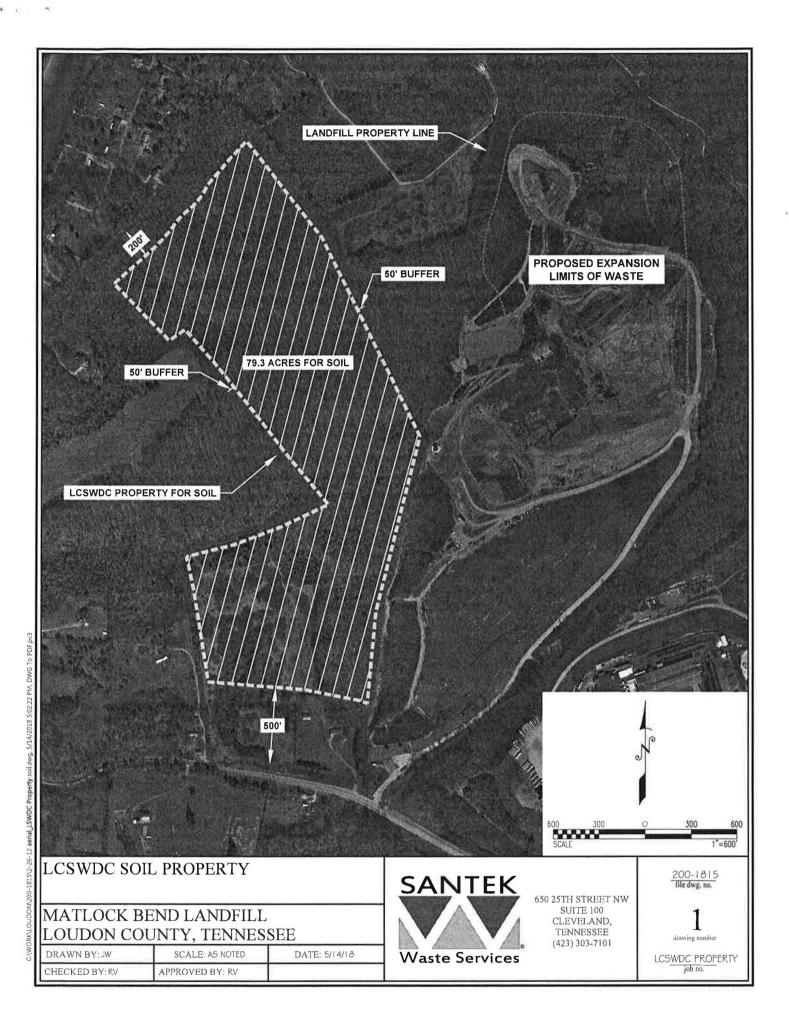
\* The foregoing proposal is based upon the following underlying assumptions:

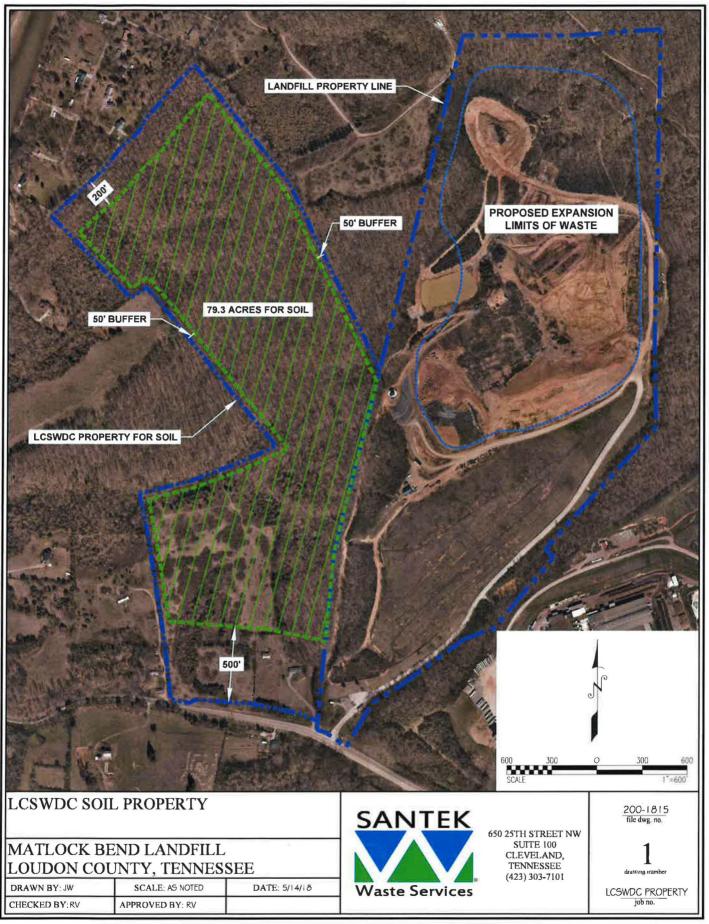
- 1. 641 tons of waste per day for 270 days per year = 173,070 tons per year
- 2. 1,314,169 tons of remaining airspace at end of 2016
- 3. Closure Costs in 2016 at \$126,728 per acre
- 4. Post-Closure Care Costs in 2016 at \$47,073 per acre

(AGREED on 1/9/18)

8 H J









### State of Tennessee DEPARTMENT OF ENVIRONMENT AND CONSERVATION KNOXVILLE ENVIRONMENTAL FIELD OFFICE 3711 MIDDLEBROOK PIKE KNOXVILLE, TENNESSEE 37921-6538

May 4, 2018

Mr. Steve Fields, Chairman Loudon County Solid Waste Disposal Commission 100 River Road Loudon, TN 37774

## RE: LEACHATE MANAGEMENT COMPLIANCE Loudon County Matlock Bend Class I Landfill-SNL 53-0203

Dear Mr. Fields:

The Division has reviewed the early versions submitted by CEC Engineering Consultants dated January 24, 2018 for demonstrating compliance with Division Rule 0400-11-01-.04(4)(a)(7)(i) and Rule 0400-11-01-.04(4)(a)(7)(iii)(II)-(III). The Division recognizes the efforts performed and information provided. Some direct measurements or cell specific flowrates must be incorporated into the site's plan. Modeling performed and leachate analysis although of some benefit has been determined to be inadequate as a standalone approach. Additionally the Division understands readings have been obtained and will continue to fully assess the collection of data points. Please submit the site plan with any necessary stamped drawings as a **minor permit modification** on or before July 2, 2018.

A complete plan that can be used to evaluate the system proposed can be attached to a Minor Permit Modification and should, at a minimum, consist of the following:

- Plan narrative explaining how they plan on achieving compliance. The narrative should discuss components that will be used, monitoring frequencies, recordkeeping, etc.
- Plan showing the site and location of each leachate sump or the area functioning as such.
- Cross section of each sump that will be retrofitted showing the elevation of the bottom of the sump, the elevation of the liner, the compliance level (12-inches above liner), the transducer location, the display panel location, etc.
- Cut-sheets of the proposed equipment, if available.

Mr. Steve Fields May 4, 2018 Page 2 of 2

The leachate storage calculations should be included as detailed in the first plan version with any pertinent information as this one document/minor modification will be a reference document for site operators and inspectors.

If you have any questions, please do not hesitate to contact Paula Plont at (865) 594-5474.

Sincerely,

Awasthi

Revendra Awasthi Environmental Field Office Manager Division of Solid Waste Management

 cc: DSWM NCO via electronic mail Knoxville DSWM Files Ashley Holt, DSWM, Deputy Director Field Operations, NCO via electronic mail Craig Almanza, Solid Waste Program Manager, NCO via electronic mail Raymond Givens, Landfill Manager, Santek









April 26, 2018

Ms. Cheryl L. Dunson Executive Vice-President of Marketing Santek Waste Services 650 25<sup>th</sup> Street, N.W., Suite 100 Cleveland, TN 37311

## VIA EMAIL AND REGULAR U.S. MAIL

## Re: Loudon County Solid Waste Disposal Commission Santek Waste Services Unauthorized Landfill Charges

Dear Ms. Dunson:

As discussed at the Loudon County Solid Waste Disposal Commission ("LCSWDC") meeting of April 10, 2018, it was recently discovered that Santek Waste Services ("Santek") has been charging certain customers of the Matlock Bend Landfill an "Environmental Fee" in addition to the applicable tipping fee. Prior to this meeting, LCSWDC was not aware that Santek had unilaterally implemented an Environmental Fee and had received no financial records of the funds received by Santek from Landfill customers as a result of this additional Environmental Fee. Attached hereto for reference are exemplar Invoices from Santek reflecting that flat Environmental Fees of \$2.35 per visit were charged to two separate Landfill customers on April 6, 2018.

Be advised that Section 10.3 of Section Sanitary Landfill Operation Agreement executed between the parties on July 7, 2007 (the "Agreement") only authorizes Santek to charge a reasonable per ton tipping fee to users of the Landfill during the term of the Agreement. Nowhere in this Section or any other Section of the Agreement is Santek authorized to charge a separate Environmental Fee. Further, Section 10.3 of the Agreement requires that Santek request approval from LCSWDC for any proposed increases in tipping fees attributable to any governmental regulations implemented after the effective date of the Agreement and which may adversely affect Santek. At no time did Santek request permission from LCSWDC to charge any Environmental Fee and in fact Santek never provided LCSWDC that it had unilaterally implemented such Environmental Fee.

Not only is Environmental Fee charged by Santek impermissible under the Agreement, but Santek's resultant failure to account for funds received from this Environmental Fee has materially impacted LCSWDC's financial position. Specifically, Santek has failed to remit the required Host Fees and Closure/Post-Closure Security Fees to LCSWDC that should have been deducted from Santek's gross receipts from all tipping fees and other charges, including the Environmental Fee. Santek's unauthorized imposition of this Environmental Fee and

KENNERLY, MONTGOMERY & FINLEY, P.C. 550 Main Street, Fourth Floor | Knoxville, Tennessee 37902 P.O. Box 442 | Knoxville, Tennessee 37901 PH (865) 546-7311 | FX (865) 524-1773 | www.kmfpc.com corresponding failure to remit any gross receipts from such Environmental Fee to LCSWDC constitutes a material breach of the Agreement.

Based upon the foregoing, LCSWDC hereby requests that Santek promptly provide a full accounting of all gross receipts received by Santek as a result of any Environmental Fee charged to customers of the Landfill since the imposition of this Environmental Fee. LCSWDC further reserves the right to conduct an independent audit of Santek's accounts for this purpose in accordance with the Agreement. Upon review of this information, LCSWDC will be in a position to evaluate all damages attributable to Santek's material breach of the Agreement in this regard.

LCSWDC is hopeful that the parties can resolve this matter amicably. However, LCSWDC expressly reserves the right to pursue any and all legal remedies available to it under the Agreement and applicable laws. Thank you for your prompt consideration of this important matter.

Sincerely,

KENNERLY, MONTGOMERY & FINLEY, P.C.

By the C. H

cc: Chairman Steve Field and Committee Members



650 25th Street, N.W., Suite 100 Cleveland, Tennessee 37311 (423) 303-7101

Email: mail@santekenviro.com Internet: www.santekenviro.com

## Monthly Operations Report Matlock Bend Landfill May 15, 2018

<u>Presented by:</u> Santek Environmental, Inc.

## I. OPERATIONS

- A. Tonnage Report
- B. Customer Report
- C. Inspection
- D. Materials Classification Report
- E. Waste Characterization Report
- F. Tire Report
- G. Quarterly Waste Origin Report
- H. Quarterly Surcharge & Inspection Fee Report
- I. Tellico Lake Shore Clean Up Results

## II. AIRSPACE UTILIZATION SCHEDULE

## III. HOST & SECURITY FEES

# LANDFILL TONNAGE VOLUME MONTH ENDING -APRIL 2018

#### MATLOCK BEND LANDFILL

#### LOUDON COUNTY

#### LENOIR CITY

2017

2017

MONTH	2017	2018	2017 TO 2018
		1	
JANUARY	15,336.42	15,858.64	522.22
FEBRUARY	14,991.58	13,865.56	(1,126.02)
MARCH	16,055.37	15,779.17	(276.20)
APRIL	14,472.05	15,147.53	675.48
MAY			0.00
JUNE			0.00
JULY			0.00
AUGUST			0.00
SEPTEMBER			0.00
OCTOBER			0.00
NOVEMBER			0.00
DECEMBER			0.00
TOTAL	60,855.42	60,650.90	(204.52)

_	MONTH	2017	2018	TO 2018
-	JANUARY	477.16	471.26	(5.90)
	FEBRUARY	424.98	419.40	(5.58)
	MARCH	498.94	496.17	(2.77)
	APRIL	507,83	524.80	16.97
	MAY			0.00
	JUNE			0.00
	JULY			0.00
	AUGUST			0.00
	SEPTEMBER			0.00
	OCTOBER			0.00
	NOVEMBER			0.00
	DECEMBER			0.00
2)	TOTAL	1,908.91	1,911.63	2.72

MONTH	2017	2018	2017 TO 2018
JANUARY	320.21	311.92	(8.29)
FEBRUARY	280.52	294.51	13.99
MARCH	375.49	353.46	(22.03)
APRIL	345.90	368.49	22.59
MAY			0.00
JUNE			0.00
JULY			0.00
AUGUST			0.00
SEPTEMBER			0.00
OCTOBER	[]		0.00
NOVEMBER			0.00
DECEMBER			0.00
TOTAL	1,322.12	1,328.38	6.26

#### DAILY AVG FOR ANY RUNNING 30 DAY PERIOD

#### DAILY AVG FOR 22.5 673.23 DAY PERIOD

#### **CITY OF LOUDON**

#### WASTE SERVICES OF TN

#### TENNESSEE TRASH

			2017	
MONTH	2017	2018	TO 2018	1
JANUARY	374.21	363.15	(11.06)	JA
FEBRUARY	316,79	344.19	27.40	FE
MARCH	407.26	371.66	(35,60)	M
APRIL	368.89	427.07	58.18	AF
MAY			0.00	M
JUNE			0.00	JU
JULY			0.00	JU
AUGUST			0.00	AL
SEPTEMBER			0.00	SE
OCTOBER			0.00	00
NOVEMBER			0.00	NO
DECEMBER			0.00	DI
TOTAL	1,467.15	1,506.07	38.92	TC

504.92

MONTH	2017	2018	TO 2018
JANUARY	2,573.63	2,437.61	(136.02)
FEBRUARY	2,358.39	2,331.36	(27.03)
MARCH	2,521.29	2,635.18	113.89
APRIL	2,350.38	2,721.66	371.28
MAY			0.00
JUNE			0.00
JULY			0.00
AUGUST			0.00
SEPTEMBER			0.00
OCTOBER			0.00
NOVEMBER			0.00
DECEMBER			0.00
TOTAL	9,803.69	10,125.81	322.12

MONTH	2017	2018	2017 TO 2018
	1	[	
JANUARY	3,735.96	3,854.46	118.50
FEBRUARY	3,572.92	3,518.63	(54.29)
MARCH	3,906.62	4,121.81	215.19
APRIL	3,800.78	4,469.98	669.20
MAY		11	0.00
JUNE			0.00
JULY			0.00
AUGUST			0.00
SEPTEMBER	2	1	0.00
OCTOBER			0.00
NOVEMBER			0.00
DECEMBER			0.00
TOTAL	15,016.28	15,964.88	948.60

# LANDFILL TONNAGE VOLUME MONTH ENDING -APRIL 2018

### KIMBERLY CLARK - PAPER WASTE

	0015	2010	2017
MONTH	2017	2018 Г	TO 2018
JANUARY	4,389.45	5,057.39	667.94
FEBRUARY	4,197.85	3,563.87	(633.98)
MARCH	3,834.53	4,234.12	399.59
APRIL	3,145.34	3,071.82	(73.52)
MAY			0.00
JUNE			0.00
JULY			0.00
AUGUST			0.00
SEPTEMBER			0.00
OCTOBER			0.00
NOVEMBER			0.00
DECEMBER			0.00
TOTAL	15,567.17	15,927.20	360.03

## TENNESSEE DIVISION OF SOLID WASTE MANAGEMENT CLASS I LANDFILL INSPECTION CHECKLIST\*

CLASS I LANDFILL

SITE	Check	Site for Enforcement	- 10	DATE 20180501	TIME 14:50	weather 76 deg F clear
Loudon C	county Landfill SNL530000	0203 21712 Highwa	ו אין	INSPECTOR P. Plont		EFO KNOX
		*SEE DISCLAIMER ON LAST	PAC	GE		
	VIOLATION	REGULATION		OBSERVATION NVO AOC V1		COMMENTS
	BUFFEI	R ZONE STANDARDS FOR SIT	IN	G LANDFILLS		
8310	BUFFER ZONE STANDARD VIOLATED	0400-11-0104(3)(a)				
		COLLECTED LEACHA	TE			
8330	LEACHATE IMPROPERLY MANAGED	0400-11-0104(4)(a)8(i-iii)	?			
8340	INADEQUATE LEACHATE COLLECTION SYSTEM	0400-11-0104(4)(a)7	?			
1		COMMUNICATIONS	s			
8130	NO COMMUNICATION DEVICES	0400-11-0104(2)(f)	?			
8		COVER MATERIAL				
8160	UNAVAILABILITY OF COVER MATERIAL.	0400-11-0104(2)(h)	?			
		DEAD ANIMALS			-	
8250	DEAD ANIMALS IMPROPERLY HANDLED	0400-11-0104(2)(k)5.(ii) (I-III	?			
		DUST CONTROL				
8190	INADEQUATE DUST CONTROL	0400-11-0104(2)(j)	?			
DUTY TO PROVIDE INFORMATION						
8530	UNSATISFACTORY RECORDS OR REPORT	S 0400-11-0102(5)(a)7 TCA 68-211-862(a)	?		-	
8590	PERMITS, PLANS, OPERATING MANUAL N AVAILABLE		?			
		FIRE SAFETY	_			
8080	EVIDENCE OF OPEN BURNING	0400-11-0104(2)(c)1	?			

	*SEE DISCLAIMER ON LAST PAGE							
	VIOLATION	REGULATION		OBSERVATION NVO AOC V1 V2	COMMENTS			
		FIRE SAFETY						
8090	INADEQUATE FIRE PROTECTION	0400-11-0104(2)(c)2	?	$\boxtimes$				
	GAS M	<b>IGRATION CONTROL</b>	STA	NDARDS				
8380	INADEQUATE GAS MIGRATION CONTROL SYSTEM	0400-11-0104(5)(a)	?					
8390	INADEQUATE MAINTENANCE OF GAS MIGRATION CONTROL SYSTEM	0400-11-0104(5)(a)	?					
	GE	NERAL FACILITY STA	NDA	RDS				
8010	INADEQUATE VECTOR CONTROL	0400-11-0104(2)(a)1	?	$\boxtimes$				
8020	ACCESS NOT LIMITED TO OPERATING HOURS	0400-11-0104(2)(a)4	?					
8030	INADEQUATE ARTIFICIAL OR NATURAL BARRIER	0400-11-0104(2)(b)1	?					
8040	INADEQUATE INFORMATION SIGNS	0400-11-0104(2)(b)2 TCA 68-211-703(h)	?					
8050	UNSATISFACTORY ACCESS ROAD(S)/PARKING AREA(S)	0400-11-0104(2)(b)3	?					
8060	CERTIFIED PERSONNEL NOT PRESENT DURING OPERATING HOURS	0400-11-0104(2)(b)5	?					
8070	UNAPPROVED SALVAGING OF WASTE	0400-11-0104(2)(b)6	?					
	LITTER CONTROL							
8110	UNSATISFACTORY LITTER CONTROL	0400-11-0104(2)(d)	?		×.			
		OPERATING EQUIP	MEN					
8140	INADEQUATE OPERATING EQUIPMENT	0400-11-0104(2)(g)	?					
8150	UNAVAILABILITY OF BACKUP EQUIPMENT	0400-11-0104(2)(g)	?					

*SEE DISCLAIMER ON LAST PAGE						
	VIOLATION	REGULATION	NVC	OBSERVATION AOC V1 V2	COMMENTS	
in.	OVE	RALL PERFORMANCE ST	ANDA	RD		
8270	WASHOUT OF SOLID WASTE	0400-11-0104(2)(a)(3)	?			
8320	INADEQUATE MAINTENANCE OF LEACHATE MANAGEMENT SYSTEM (INSPECTOR TO CHECK AND RECORD LEACHATE LEVELS AT EVERY LANDFILL SUMP)	0400-11-0104(2)(a)(3) 0400-11-0104(4)(a)7				
8350	LEACHATE OBSERVED AT THE SITE	0400-11-0104(2)(a)(3) 0400-11-0104(4)(a)6,			at base of newest waste at interface with older lower waste wet areas emerging next to highly compacted road, no flow observed clay darker- need to add clay & compact this interface area	
8360	LEACHATE ENTERING RUN-OFF	0400-11-0104(2)(a)(3) 0400-11-0104(4)(a)6	?			
8370	LEACHATE ENTERING A WATER COURSE	0400-11-0104(2)(a)(3) 0400-11-0104(4)(a)6	?			
8420	POTENTIAL FOR EXPLOSIONS OR UNCONTROLLED FIRES	0400-11-0104(2)(a)2 0400-11-0104(5)(a)	?			
8490	EXCESSIVE POOLING OF WATER	0400-11-0104 (2)(a)3 0400-11-0104(8)(c)4(iii)	2			
8520	DUMPING OF WASTE INTO WATER	0400-11-0104 (2)(a)3	?			
		PERMANENT BENCHM	ARK			
8280	NO PERMANENT BENCHMARK	0400-11-0104(2)(o)	2			
4.		PERSONNEL SERVIC	S			
8120	INADEQUATE EMPLOYEE FACILITIES	0400-11-0104(2)(e)	2			
PROPER OPERATION AND MAINTENANCE						
8540	GROUNDWATER MONITORING SYSTEM IMPROPERLY MAINTAINED		²  ⊠			
K.	RA	NDOM INSPECTION PR	GRAN	Λ		
8290	INADEQUATE RANDOM INSPECTION PROGRAM	0400-11-0104(2)(s)	2		reviewed April's log today no issues	
RECORDS OF ORIGIN AND AMOUNT OF SOLID WASTE						

		*SEE DISCLAIMER ON LAS	ST PA	AGE	
	VIOLATION	REGULATION		OBSERVATION NVO AOC V1 V2	COMMENTS
	RECORDS OF	ORIGIN AND AMOUN	IT O	F SOLID WASTE	A second to any second to any
8610	NO OPERATING SCALES AND/OR FAILURE TO MAINTAIN WASTE RECORDS	TCA 68-211-862(a)(b) (1)(2)	?		
	RUN-ON	, RUN-OFF, AND EROS	SION	CONTROL	
	INADEQUATE MAINTENANCE OF RUN-	0400-11-0104(2)(i)1-5	?		
8170	ON/RUN-OFF SYSTEM(5)	0400-11-0104(8)(c)4(i)		$\boxtimes \Box \Box \Box$	
0400	INADEQUATE EROSION CONTROL	0400-11-0104(2)(i)6	?		
8180		0400-11-0104(8)(c)4(ii)		$\boxtimes$	
	SPEC	IAL WASTE APPROVAL	L PR	OCESS	
8300	MISHANDLING OF SPECIAL WASTE	0400-11-0101(4)(d)1	?		
Q	UNI	AWFUL METHODS OF			
	OPERATION DOES NOT CORRESPOND WITH	TCA 68-211-104(3)	?	UJAL	
8570	ENGINEERING PLANS (EVALUATE AND RECORD THE APPROXIMATE INTERIOR AND EXTERIOR SLOPE OF THE LANDFILL)	TCA 68-211-105(b)	ſ	$\boxtimes$ $\Box$ $\Box$ $\Box$	site is filling up top, no change to exterior slope and still under permit limits
8580	OPERATION DOES NOT CORRESPOND WITH PERMIT CONDITIONS	TCA 68-211-104(3) 0400-11-0102(5)(a)(1)			
		VACANT			
8260	VACANT	vacant			
8550	VACANT	vacant			
8560	VACANT	vacant			
	WASTE H	ANDLING AND COVER	R ST	ANDARDS	
8430	WASTE NOT CONFINED TO A MANAGEABLE AREA	0400-11-0104(6)(a)1	?		
8440	IMPROPER SPREADING OF WASTE	0400-11-0104(6)(a)2	?		
8450	IMPROPER COMPACTING OF WASTE	0400-11-0104(6)(a)2	?		

*SEE DISCLAIMER ON LAST PAGE									
	VIOLATION	REGULATION	OBSERVATION NVO AOC V1 V2 COMMENTS						
	WASTE HANDLING AND COVER STANDARDS								
8460	UNSATISFACTORY INITIAL COVER	0400-11-0104(6)(a)3 0400-11-0104(6)(a)5							
8470	UNSATISFACTORY INTERMEDIATE COVER	0400-11-0104(6)(a)4 0400-11-0104(6)(a)5							
8480	UNSATISFACTORY FINAL COVER	0400-11-0104(6)(a)6 0400-11-0104(8)(c)4	<sup>?</sup> 🗵 🗆 🗆						
8510	UNSATISFACTORY STABILIZATION OF COVER	0400-11-0104(6)(a)5,6							
		WASTE RESTRICTION	VS						
8210	UNAUTHORIZED WASTE ACCEPTED	0400-11-0104(2)(k)1 0400-11-0104(2)(k)6							
8220	UNAPPROVED SPECIAL WASTE ACCEPTED	0400-11-0101(4)(b) 0400-11-0101(4)(c)5	<sup>?</sup> 🗵 🗆 🗆						
8230	TIRES IMPROPERLY HANDLED	0400-11-0104(2)(k)3.(i)	<sup>?</sup> 🖂 🗆 🗆 🗆						
8240	MEDICAL WASTE IMPROPERLY HANDLED	0400-11-0104(2)(k)4.(i-iv							

\*Disclaimer: The information contained in these documents (checklists/notes, etc.) is not intended to be all inclusive and is subject to change. These documents are intended solely for use by DSWM staff. These documents are not a substitute for evaluation of compliance in accordance with applicable laws and regulations. These documents are not intended for, nor can they be relied upon, to create any rights, substantive or procedural, enforceable or useable by any party in litigation with the State of Tennessee or its employees.

Sump and Tank Level Readings

cell H & F sumps both at 23 inches today during inspection. Tank had ~ 3feet of liquids. No issue. Flow meter newly installed with 2 days of data recorded.

Additional Comments

After work the interface of the new waste area to the older lower area send inspector site photos showing condition of that area. Areas observed as wet but not running so AOC level identified with request to add more clay & compaction to address and improve clay to clay bonding/sealing.

# Materials Classification Report Matlock Bend Landfill Monthly Tonnage Summary April 2018

Material	Tonnage	2015 Sluc	2015 Sludge %		2016 Sludge %	
MSW		January	2%	January	4%	
		February	3%	February	3%	
MSW	11,093	March	3%	March	4%	
		April	1%	April	3%	
Special Waste		May	2%	May	4%	
		June	1%	June	2%	
Dther	3,208	July	5%	July	2%	
		August	2%	August	3%	
Ash	0	September	2%	September	2%	
		October	2%	October	3%	
Sludge	846	November	3%	November	3%	
		December	5%	December	3%	
Total Special Waste	4,054					
		2017 Sluc	lge %	2018 Sluc	ige %	
Fotal MSW & SW	15,148					
		January	5%	January	4%	
		February	8%	February	4%	
Tires	44	March	8%	March	5%	
		April	7%	April	6%	
otal Material	15,192	May	4%	May	0%	
		June	2%	June	0%	
		July	3%	July	0%	
6 MSW	73%	August	4%	August	0%	
		September	7%	September	0%	
6 Special Waste	27%	October	8%	October	0%	
		November	6%	November	0%	
6 Sludge	6%	December	5%	December	0%	

Material	Jan	Feb	Mar	Apr	May	Jun	Jul	Aug	Sep	Oct	Nov	Dec	Total
MSW	9,932	9,544	10,669	11,093	0	0	0	0	0	0	0	0	41,238
Special Waste	5,926	4,321	5,110	4,054	0	0	0	0	0	0	0	0	19,411
Tires	27	35	20	44	0	0	0	0	0	0	0	0	126
Total	15,885	13,900	15,799	15,192	0	0	0	0	0	0	0	0	60,776
%													
MSW	63%	69%	68%	73%	#DIV/0!	68%							
Special Waste	37%	31%	32%	27%	#DIV/0!	32%							
Total	100%	100%	100%	100%	#DIV/0!	100%							

# 2018 Loudon MSW and Special Waste Analysis

Month	Tonnage
Jul-17	47.28
Aug-17	54.96
Sep-17	39.52
Oct-17	33.36
Nov-17	37.12
Dec-17	49.34
Jan-18	19.74
Feb-18	26.26
Mar-18	18.18
Apr-18	60,58
May-18	
Jun-18	
Total (tons)	386.34

# 2017-2018 Matlock Bend Landfill Tire Report

La	andfill Origin R	eport for L	oudon Co	ounty, Tenr	lessee	
	Advertis	ed Tipping	Fee Per to	on \$28.45		
Origin of Waste (Name of County)	Waste Received From County, Transfer Station or Other	Q1 2018	Q2 2018	Q3 2018	Q4 2018	YTD Total
Anderson	County	38.87				
Knox	County	367.24				
Loudon	County	41,127.85				
McMinn	County	297.91				
Monroe	County	996.11				
Roane	County	2,474.62				
Blount	County	193.12				
Meigs	County	7.65				
Rhea	County	0.00				
Bradley	County	0.00				
		45,503.37		0.00	0.00	45,503.3

ELECTRONIC CONTRACTOR	STATE OF TENNESSEE DEPARTMENT OF ENVIRONMENT AND CONSERVATION DIVISION OF SOLID WASTE MANAGEMENT WILLIAM R. SNODGRASS TENNESSEE TOWER 312 ROSA L. PARKS AVENUE, 14TH FLOOR NASHVILLE, TN 37243 QUARTERLY SOLID WASTE SURCHARGE AND FACILITY INSPECTION FEE REP	FORM	YEAR 2018 QUARTER QUARTER Q1 JAN - M Q2 APR - JU	
			Q3 JUL - SE	P
FACILIT				DEC
SNL	53-103-0203 Matlock Bund Landhill			
in crosses si er		STATE	ZIP	
	2 HWY 72 North boudon -	TN	37774	_
	MANAGER OR SITE OPERATOR (AREA CODE) + PHONE EMAIL	~		
houd	on Country Sankle Environmental LLC 423-303-7101 (mille	rCs	ianteleenuin	1.40
2. FEE	CALCULATION		L	INE
LINE 1	AMOUNT OF WASTE RECEIVED FIRST MONTH OF REPORTING QUARTER	15,8	58.64 TONS	1
LINE 2	AMOUNT OF WASTE RECEIVED SECOND MONTH OF REPORTING QUARTER	13,8	45.50 TONS	2
LINE 3	AMOUNT OF WASTE RECEIVED THIRD MONTH OF REPORTING QUARTER	15,7	79.17 TONS	3
LINE 4	TOTAL AMOUNT OF WASTE RECEIVED <b>ADD</b> LINE1 + LINE2 + LINE3	45.5	03.37 TONS	4
LINE 5	SURCHARGE MULTIPLY LINE 4	x <u>.90</u>	40,953.04	5
ΥĽ	CHECK IF YOU ARE CLAIMING THE 1% "ON-TIME PAYMENT DEDUCTION", IF NOT, ENTER \$0.00 ON LINE	6		
LINE 6	1% DEDUCTION IF PAYMENT MADE ON-TIME MULTIPLY LINE 5	X <u>.01</u>	409.53	6
LINE 7	SUBTOTAL SUBTRACT LINE 5 -	LINE 6	40,543.51	7
LINE 8	FACILITY INSPECTION FEE MULTIPLY LINE 4	X <u>.35</u>	15924.18	8
LINE 9	SUBTOTAL ADD LINE 7 +	LINE 8	Se, 469.69	9
LINE 10	OUTSTANDING DEBIT ENTER DEBIT AMOUNT HERE, ADD TO LINE 9 AND ENTER TOTAL ON I	LINE 12	ø	10
INE 11	OUTSTANDING CREDIT ENTER CREDIT AMOUNT HERE, SUBTRACT FROM LINE 9 AND ENTER TOTAL ON I	LINE 12	ø	11
LINE 12	TOTAL DUE PAY THIS AMOUNT	\$ \$ 5	6,469.69	12
<b>Q</b> 1	FEES DUE Q2 FEES DUE Q3 FEES DUE Q4 FEES DUE MAKE REMITTANCE PAYABLE TO: T APRIL 30 JULY 31 OCTOBER 31 JANUARY 31	REASURE	R, STATE OF TENNES	SEE.
3. CERT	IFICATION REQUIRED			
l certify informat false info	under penalty of law that this document and all attachments were prepared by me, or under my direction ion is to the best of my knowledge and belief, true, accurate, and complete. I am aware that there are sign prmation, including the possibility of fine and imprisonment. As specified in Tennessee Code Annotated S on is made under penalty of perjury.	nificant pe lection 39	enalties for submitti	
	ATURE OF OWNER / OPERATOR Jamie Mills	U		
<u></u>	taff Accountant			FD10251

## **Cheryl Dunson**

From:Denny FryeSent:Wednesday, April 11, 2018 2:51 PMTo:Cheryl DunsonSubject:RE: Lake shore clean up

Morgan – 1.09 tons Poplar - .90 tons Clear Creek - .59 tons Kahite Maint. - .65 tons

Here you go. Let me know if you need anything else.

From: Cheryl Dunson Sent: Wednesday, April 11, 2018 10:20 AM To: Denny Frye <dfrye@santekenviro.com> Subject: FW: Lake shore clean up

Good morning, Denny!

Please see the email below from Mr. Waldrop about tonnages for the Tellico Lake clean up. Can you help me with this, please, or do I need to talk to someone else?

Thanks,

Cheryl

Cheryl L. Dunson EVP of Marketing



650 25th Street N.W., Suite 100 Cleveland, TN 37311 423-303-7107 Direct 423-284-8876 Cell cheryl@santekenviro.com www.santekenviro.com

"You can't live a perfect day without doing something for someone who will never be able to repay you." - John Wooden

## Matlock Bend Landfill - Module I-A 2018 Airspace Projection / Construction Schedule

	-	MONTHLY TONNAGE 15,019		UTILIZATION FACTOR 1.44		
DATE	REMAINING AIRSPACE <sup>1</sup> (CY)	TONNAGE	ACTUAL / PROJECTED <sup>2</sup>	UTILIZATION FACTOR (CY/TON) <sup>3</sup>	MONTHLY VOLUME CONSUMED (CY)	ENDING MONTHLY REMAINING AIRSPACE (CY)
Sept. 7, 2017	260,032	π.				· .
Sept. 8 - 30, 2017	(A)	13,104	А	1.44	18,870	241,162
October	( <b>#</b> )	17,669	A	1.44	25,443	215,719
November	(a))	16,195	А	1.44	23,321	192,398
December	(2)	15,566	A	1.44	22,415	169,983
January '18	( <b>4</b> )	15,885	А	1.44	22,874	147,109
February		13,724	A	1.44	19,763	127,346
March	14	16,142	А	1.44	23,244	104,102
April	171	15,192	A	1.44	21,876	82,225
May	44	12,120	Р	1.44	17,453	64,772
June	(5)	12,120	Р	1.44	17,453	47,320
July	14	12,120	Р	1.44	17,453	29,867
August	131	12,120	Р	1.44	17,453	12,414
September	· · ·	12,120	Р	1.44	17,453	0
October		12,120	Р	1.44	17,453	0
November		12,120	Р	1,44	17,453	0
December		12,120	Р	1.44	17,453	0

September-2018

 1 = Remaining airspace based on September 7, 2017 aerial survey.
 Full Date

 2 = Projected tonnages are based on a 3 month average per Matt Dillard on 6-2-09.
 3 = Utilization rate based on the annual utilization rate per October 27, 2008 construction meeting (Avg. Utilization = 1.24 cy/ton)

"Note: April minus 3,072 tons per month for Kimberly Clark is 12,120.

Tonnage	for	Past	3	Months
---------	-----	------	---	--------

February	13,724
March	16,142
April	15,192
Average	15,019

cc: Tim

Matt Cheryl Ron Raymond Jason Mark



650 25<sup>th</sup> Street NW, Ste 100 Cleveland, TN 37311

Phone: (423) 303-7101 Toll Free: (800) 467-9160 www.santekenviro.com May 11, 2018

Loudon County Solid Waste Disposal Commission 100 River Road P.O. Box 351 Loudon, TN 37774

Dear Steve:

Pursuant to Section 10.6 and 10.7 of the Sanitary Landfill Operation Agreement between Loudon and Santek as of July 1, 2007, Santek agreed to pay the Commission a host fee and security fee as defined in the Agreement. The following recap reflects the calculation for the period April 1, 2018 to April 30, 2018:

Host Fees (Greater of below) -	
Total Tip Fees Billed	\$315,086.69
Host Fee Percentage	4.00%
C	\$ 12,603.47
Minimum Fee	\$ 10,652.00
Security Fees (Greater of below) –	
Total Tonnage Received	15,147.53
Rate per ton	<u>\$ 1.00</u>
Total	\$ 15,147.53
Total Tip Fees Billed	\$315,086.69
Security Fee Percentage	5.00%
<u> </u>	\$ 15,754.33

Our checks in payment of the above fees have been remitted to the above address for the Commission. Should you have any questions or need additional information, please let me know.

Sincerely,

Mark C. Mathys Vice President of Finance & Corporate Controller