# Loudon County Commission Workshop

Loudon, Tennessee Monday, October 21, 2024 Courthouse Annex G:00 PM

#### AGENDA

To provide public comment, prior to the start of the meeting please write your name on the sign -up sheet located on the podium for the Public Hearing

- 1) Comments by Members of the General Public
- 2) Loudon County Codes Enforcement Director Jim Jenkins
  - A) A RESOLUTION AMENDING THE ZONING MAP OF LOUDON COUNTY, TENNESSEE, PURSUANT TO CHAPTER SEVEN, §13-7-105 OF THE TENNESSEE CODE ANNOTATED, TO REZONE FROM A-1, R-E, F-1, AGRICULTURE FORESTRY DISTRICT, SINGLE FAMILY EXCLUSIVE OVERLAY DISTRICT, FLOODWAY DISTRICT TO A-3, R-E, F-1, DEVELOPING AGRICULTURE DISTRICT, SINGLE FAMILY EXCLUSIVE OVERLAY DISTRICT, FLOODWAY DISTRICT. LOUDON COUNTY TAX MAP 036, PARCELS 158.00, APPROXIMATLEY 1.76 ACRES ONLY, LOCATED 270 KISER STATION RD, LOUDON COUNTY, TN, SITUATED IN THE 3RD LEGISLATIVE DISTRICT
  - B) A RESOLUTION AMENDING THE ZONING WAP OF LOUDON COUNTY, TENNESSEE, PURSUANT TO CHAPTER SEVEN, §13-7-105 OF THE TENNESSEE CODE ANNOTATED, TO REZONE FROM A-2, RURAL RESIDENTIAL DISTRICT, TO A-3, DEVELOPING AGRICULTURE DISTRICT, LOUDON COUNTY TAX MAP 084, PARCEL 069.02, APPROXIMATELY 1 ACRE ONLY, LOCATED 859 MCGHEERD, LOUDON COUNTY, TN, SITUATED IN THE 3RD LEGISLATIVE DISTRICT

- C) A RESOLUTION AMENDING THE ZONING MAP OF LOUDON COUNTY, TENNESSEE, PURSUANT TO CHAPTER SEVEN, §13-7-105 OF THE TENNESSEE CODE ANNOTATED, TO REZONE FROM A-1, AGRICULTURE FORESTRY DISTRICT TO A-2 RURAL RESIDENTIAL DISTRICT. APPROXIMATELY 3 ACRES ONLY LOUDON COUNTY TAX MAP 076, PARCEL 055.00, LOCATED 15101 SUNNYSIDERD, LOUDON COUNTY, TN, SITUATED IN THE 4TH LEGISLATIVE DISTRICT
- D) A RESOLUTION AMENDING THE ZONING MAP OF LOUDON COUNTY, TENNESSEE, PURSUANT TO CHAPTER SEVEN, §13-7-105 OF THE TENNESSEE CODE ANNOTATED, TO REZONE FROM A-1, AGRICULTURE FORESTRY DISTRICT TO A-3, DEVELOPING AGRICULTURE DISTRICT. APPROXIMATELY 2 ACRES ONLY LOUDON COUNTY TAX MAP 077, PARCEL 008.00 LOCATED MAYORD, LOUDON COUNTY, TN, SITUATED IN THE 4<sup>TH</sup> LEGISLATIVE DISTRICT
- E) A RESOLUTION AMENDING THE ZONING MAP OF LOUDON COUNTY, TENNESSEE, PURSUANT TO CHAPTER SEVEN, §13-7-105 OF THE TENNESSEE CODE ANNOTATED, TO REZONE FROM A-2, RURAL RESIDENTIAL DISTRICT, TO A-3, DEVELOPING AGRICULTURE DISTRICT, LOUDON COUNTY TAX MAP 084, PARCEL 085.00, APPROXIMATELY 1 ACRE ONLY, LOCATED 7299 NILES FERRY RD, LOUDON COUNTY, TN, SITUATED IN THE 3RD LEGISLATIVE DISTRICT
- F) A RESOLUTION AMENDING THE ZONING WAP OF LOUDON COUNTY, TENNESSEE, PURSUANT TO CHAPTER SEVEN, §13-7-105 OF THE TENNESSEE CODE ANNOTATED, TO REZONE FROM A-1, AGRICULTURE FORESTRY DISTRICT TO A-3, DEVELOPING AGRICULTURE DISTRICT. APPROXIMATELY 1 ACRE ONLY LOUDON COUNTY TAX MAP 072, PARCEL 058.08 LOCATED 8475 ERIE RD, LOUDON COUNTY, TN, SITUATED IN THE 4TH LEGISLATIVE DISTRICT

## 3) Commissioner - Rosemary Quillen

A) Any updates after tax increase for school project, traffic study, bonds

#### 4) Commissioner - Bill Satterfield

A) Two wheelchairs for courthouse Annex (one for the upper and lower level-total 2) to help accommodate customers using services in the Annex building

5) Director of Accounts and Budgets – Erin Rice A) Budget Recommendations

RESOLUTION	

A RESOLUTION AMENDING THE ZONING MAP OF LOUDON COUNTY, TENNESSEE, PURSUANT TO CHAPTER SEVEN, §13-7-105 OF THE TENNESSEE CODE ANNOTATED, TO REZONE FROM A-1, R-E, F-1, AGRICULTURE FORESTRY DISTRICT, SINGLE FAMILY EXCLUSIVE OVERLAY DISTRICT, FLOODWAY DISTRICT TO A-3, R-E, F-1, DEVELOPING AGRICULTURE DISTRICT, SINGLE FAMILY EXCLUSIVE OVERLAY DISTRICT, FLOODWAY DISTRICT.

LOUDON COUNTY TAX MAP 036, PARCELS 158.00, APPROXIMATLEY 1.76 ACRES ONLY,
LOCATED 270 KISER STATION RD, LOUDON COUNTY, TN, SITUATED IN THE 3<sup>RD</sup> LEGISLATIVE DISTRICT

WHEREAS, the Loudon County Commission, in accordance with Chapter Seven, §13-7-105 of the <u>Tennessee Code Annotated</u>, may from time to time, amend the number, shape, boundary, area or any regulation of or within any district or districts, or any other provision of any zoning resolution, and

WHEREAS, the Regional Planning Commission has forwarded a recommendation regarding the amendment to the Zoning Map of Loudon County, Tennessee,

WHEREAS, a notice of public hearing and a description of the resolution appeared in, <u>The Daily Edition</u> on <u>October 11, 2024</u> consistent with the provisions of <u>Tennessee Code Annotated</u>, §13-7-105, and

NOW, THEREFORE, BE IT RESOLVED by the Loudon County Commission that the **Zoning** Map of Loudon County, Tennessee be amended as follows:

Located 270 Kiser Station Rd, situated in the 3rd Legislative District, referenced by Tax Map 036, Parcel 158.00 to be rezoned from A-1, R-E, F-1 (Agriculture Forestry District) (Single family Exclusive Overlay District) (Floodway District) to A-3, R-E, F-1 (Developing Agriculture District) (Single Family Exclusive Overlay District) (Floodway District) Approximately 1.796 acres only

BE IT FINALLY RESOLVED, that this Resolution shall take effect immediately, the public welfare requiring it.

ATTEST	LOUDON COUNTY CHAIRMAN
	DATE:
APPROVED: LOUDON COUNTY MA	YOR
The votes on the question of approval of follows:	this Resolution by the Planning Commission are as
APPROVED:	
DISAPPROVED:	
ABSTAINED:	
<u> </u>	

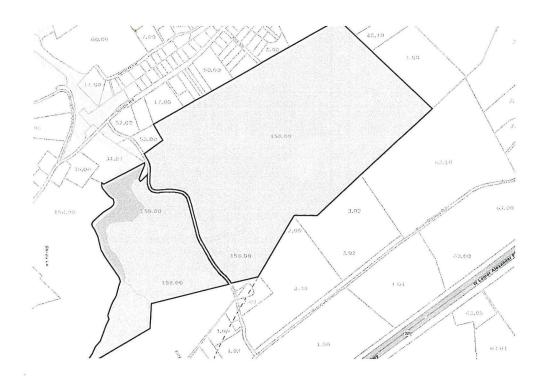
ATTEST: SECRETARY LOUDON COUNTY REGIONAL PLANNING COMMISSION

Dated: 10-11-24

RESOLUTION NO.

#### ILLUSTRATION ATTACHMENT

REZONE FROM A-1/R-E, F-1 (AGRICULTURE FORESTRY DISTRICT)
(SINGLE FAMILY EXCLUSIVE OVERLAY DISTRCIT) (FLOODWAY DISTRICT)
TO A-3, R-E, F-1 (DEVELOPING AGRICULTURE DISTRICT)
(SINGLE FAMILY EXCLUSIVE OVERLAY DISTRICT) (FLOODWAY DISTRICT)
REFERENCED BY LOUDON COUNTY TAX MAP 036, PARCEL 158.00
APPROXIMATLEY 1.76 ACRES ONLY
LOCATED AT 270 KISER STATION RD,
LOUDON COUNTY, TN, SITUATED IN THE
3RD LEGISLATIVE DISTRICT



RESOL	UTION	
TOOL	TO LLOIN	

A RESOLUTION AMENDING THE ZONING MAP OF LOUDON COUNTY, TENNESSEE, PURSUANT TO CHAPTER SEVEN, §13-7-105 OF THE TENNESSEE CODE ANNOTATED, TO REZONE FROM A-2, RURAL RESIDENTIAL DISTRICT, TO A-3, DEVELOPING AGRICULTURE DISTRICT, LOUDON COUNTY TAX MAP 084, PARCEL 069.02, APPROXIMATELY 1 ACRE ONLY, LOCATED 859 MCGHEE RD, LOUDON COUNTY, TN, SITUATED IN THE 3<sup>RD</sup> LEGISLATIVE DISTRICT

WHEREAS, the Loudon County Commission, in accordance with Chapter Seven, §13-7-105 of the Tennessee Code Annotated, may from time to time, amend the number, shape, boundary, area or any regulation of or within any district or districts, or any other provision of any zoning resolution, and

WHEREAS, the Regional Planning Commission has forwarded a recommendation regarding the amendment to the Zoning Map of Loudon County, Tennessee,

WHEREAS, a notice of public hearing and a description of the resolution appeared in, <u>The Daily Edition</u> on <u>October 11, 2024</u> consistent with the provisions of <u>Tennessee Code Annotated</u>, §13-7-105, and

NOW, THEREFORE, BE IT RESOLVED by the Loudon County Commission that the <u>Zoning Map of Loudon County</u>, <u>Tennessee</u> be amended as follows:

Located 859 McGhee Rd, situated in the 3<sup>rd</sup> Legislative District, referenced by Tax Map 084, Parcel 069.02, to be rezoned from A-2 (Rural Residential District) to A-3(Developing Agriculture District). Approximately 1 acre only

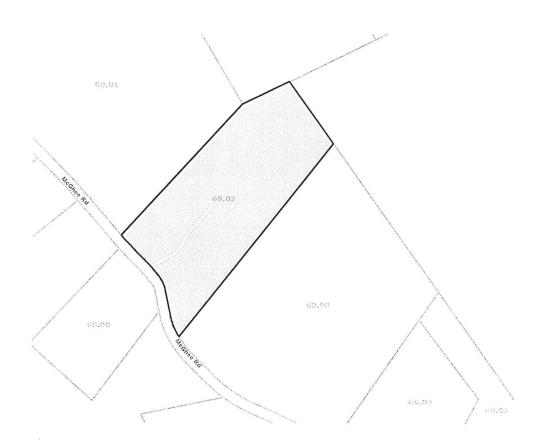
BE IT FINALLY RESOLVED, that this Resolution shall take effect immediately, the public welfare requiring it.

ATTEST	LOUDON COUNTY CHAIRMAN
	DATE:
APPROVED: LOUDON COUNTY MA	YOR
The votes on the question of approval of follows:	this Resolution by the Planning Commission are as
APPROVED:	
DISAPPROVED:	
ABSTAINED:	•
Pareday Molow	

ATTEST: SECRETARY LOUDON COUNTY REGIONAL PLANNING COMMISSION

RESOL	LUTION NO.	

REZONE FROM A-2 (RURAL RESIDENTIAL DISTRICT)
TO A-3 (DEVELOPING AGRICULTURE DISTRICT)
REFERENCED BY LOUDON COUNTY TAX MAP 084, PARCEL 069.02
APPROXIMATELY 1 ACRE ONLY
LOCATED AT 859 MCGHEE RD,
LOUDON COUNTY, TN, SITUATED IN THE
3<sup>RD</sup> LEGISLATIVE DISTRICT



RESOLUTION	

A RESOLUTION AMENDING THE ZONING MAP OF LOUDON COUNTY, TENNESSEE, PURSUANT TO CHAPTER SEVEN, §13-7-105 OF THE TENNESSEE CODE ANNOTATED, TO REZONE FROM A-1, AGRICULTURE FORESTRY DISTRICT TO A-2 RURAL RESIDENTIAL DISTRICT.

APPROXIMATELY 3 ACRES ONLY
LOUDON COUNTY TAX MAP 076, PARCEL 055.00,
LOCATED 15101 SUNNYSIDE RD, LOUDON COUNTY, TN, SITUATED IN THE

4<sup>TH</sup> LEGISLATIVE DISTRICT

WHEREAS, the Loudon County Commission, in accordance with Chapter Seven, §13-7-105 of the Tennessee Code Annotated, may from time to time, amend the number, shape, boundary, area or any regulation of or within any district or districts, or any other provision of any zoning resolution, and

WHEREAS, the Regional Planning Commission has forwarded a recommendation regarding the amendment to the Zoning Map of Loudon County, Tennessee,

WHEREAS, a notice of public hearing and a description of the resolution appeared in, <u>The Daily Edition</u> on <u>October 11, 2024</u> consistent with the provisions of <u>Tennessee Code Annotated</u>, §13-7-105, and

NOW, THEREFORE, BE IT RESOLVED by the Loudon County Commission that the <u>Zoning Map of Loudon County</u>, <u>Tennessee</u> be amended as follows:

Located 15101 Sunnyside Rd, situated in the 4<sup>th</sup> Legislative District, referenced by Tax Map 076, Parcel 055.00 to be rezoned from A-1 (Agriculture Forestry District) to A-2 (Rural Residential District) Approximately 3 acres only

BE IT FINALLY RESOLVED, that this Resolution shall take effect immediately, the public welfare requiring it.

ATTEST	LOUDON COUNTY CHAIRMAN
	DATE:
APPROVED: LOUDON COUNTY MAY	<del>OR</del>
The votes on the question of approval of thi follows:	s Resolution by the Planning Commission are as
APPROVED:	
DISAPPROVED:	
ABSTAINED:	
Paruela La Mexan	

ATTEST: SECRETARY LOUDON COUNTY REGIONAL PLANNING COMMISSION

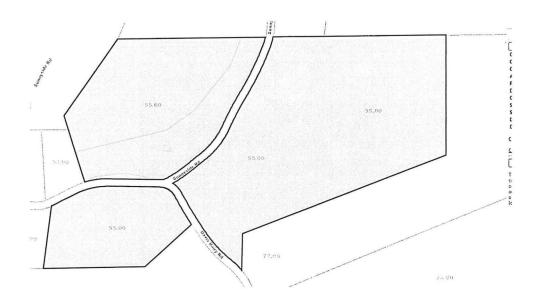
RESOLUTION NO.	
----------------	--

REZONE FROM A-1 (AGRICULTURE FORESTRY DISTRICT)

TO A-2 (RURAL RESIDENTIAL DISTRICT)

REFERENCED BY LOUDON COUNTY TAX MAP 076, PARCEL 055.00,
LOCATED AT 15101 SUNNYSIDE RD, APPROXIMATELY 3 ACRES ONLY
LOUDON COUNTY, TN, SITUATED IN THE

4<sup>TH</sup> LEGISLATIVE DISTRICT



RESOLUTION	

A RESOLUTION AMENDING THE ZONING MAP OF LOUDON COUNTY, TENNESSEE, PURSUANT TO CHAPTER SEVEN, §13-7-105 OF THE TENNESSEE CODE ANNOTATED, TO REZONE FROM A-1, AGRICULTURE FORESTRY DISTRICT TO A-3, DEVELOPING AGRICULTURE DISTRICT.

APPROXIMATELY 2 ACRES ONLY
LOUDON COUNTY TAX MAP 077, PARCEL 008.00
LOCATED MAYO RD, LOUDON COUNTY, TN, SITUATED IN THE 4<sup>TH</sup> LEGISLATIVE DISTRICT

WHEREAS, the Loudon County Commission, in accordance with Chapter Seven, §13-7-105 of the <u>Tennessee Code Annotated</u>, may from time to time, amend the number, shape, boundary, area or any regulation of or within any district or districts, or any other provision of any zoning resolution, and

WHEREAS, the Regional Planning Commission has forwarded a recommendation regarding the amendment to the Zoning Map of Loudon County, Tennessee,

WHEREAS, a notice of public hearing and a description of the resolution appeared in, <u>The Daily Edition</u> on <u>October 11, 2024</u> consistent with the provisions of <u>Tennessee Code Annotated</u>, §13-7-105, and

**NOW, THEREFORE, BE IT RESOLVED** by the Loudon County Commission that the **Zoning** Map of Loudon County, Tennessee be amended as follows:

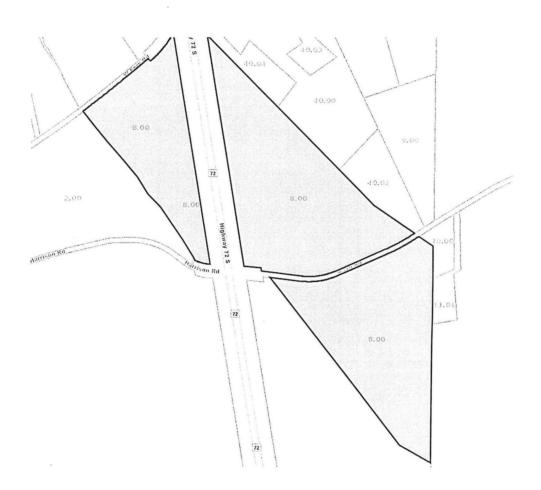
Located Mayo Rd, situated in the 4<sup>th</sup> Legislative District, referenced by Tax Map 077, Parcel 008.00 to be rezoned from A-1 (Agriculture Forestry District) to A-3 (Developing Agriculture District). Approximately 1 acre only

BE IT FINALLY RESOLVED, that this Resolution shall take effect immediately, the public welfare requiring it.

ATTEST	LOUDON COUNTY CHAIRMAN
	DATE:
APPROVED: LOUDON COUNTY MAY	<del>OR</del>
The votes on the question of approval of thi follows:	is Resolution by the Planning Commission are as
APPROVED:	
disapproved:	
ABSTAINED:	
Panuela D Mc Low	

ATTEST: SECRETARY LOUDON COUNTY REGIONAL PLANNING COMMISSION

REZONE FROM A-1 (AGRICULTURE FORESTRY DISTRICT)
TO A-3 (DEVELOPING AGRICULTURE DISTRICT). APPROXIMATELY 2 ACRES ONLY
REFERENCED BY LOUDON COUNTY TAX MAP 077, PARCEL 008.00
LOCATED AT MAYO RD, LOUDON COUNTY, TN,
SITUATED IN THE
4<sup>th</sup> LEGISLATIVE DISTRICT



A RESOLUTION AMENDING THE ZONING MAP OF LOUDON COUNTY, TENNESSEE, PURSUANT TO CHAPTER SEVEN, §13-7-105 OF THE TENNESSEE CODE ANNOTATED, TO REZONE FROM A-2, RURAL RESIDENTIAL DISTRICT, TO A-3, DEVELOPING AGRICULTURE DISTRICT, LOUDON COUNTY TAX MAP 084, PARCEL 085.00, APPROXIMATELY 1 ACRE ONLY, LOCATED 7299 NILES FERRY RD, LOUDON COUNTY, TN, SITUATED IN THE 3<sup>RD</sup> LEGISLATIVE DISTRICT

WHEREAS, the Loudon County Commission, in accordance with Chapter Seven, §13-7-105 of the Tennessee Code Annotated, may from time to time, amend the number, shape, boundary, area or any regulation of or within any district or districts, or any other provision of any zoning resolution, and

WHEREAS, the Regional Planning Commission has forwarded a recommendation regarding the amendment to the Zoning Map of Loudon County, Tennessee,

WHEREAS, a notice of public hearing and a description of the resolution appeared in, <u>The Daily Edition</u> on <u>October 11, 2024</u> consistent with the provisions of <u>Tennessee Code Annotated</u>, §13-7-105, and

NOW, THEREFORE, BE IT RESOLVED by the Loudon County Commission that the <u>Zoning Map of Loudon County</u>, <u>Tennessee</u> be amended as follows:

Located 7299 Niles Ferry Rd, situated in the 3<sup>rd</sup> Legislative District, referenced by Tax Map 084, Parcel 085.00, to be rezoned from A-2 (Rural Residential District) to A-3(Developing Agriculture District). Approximately 1 acre only

BE IT FINALLY RESOLVED, that this Resolution shall take effect immediately, the public welfare requiring it.

ATTEST	LOUDON COUNTY CHAIRMAN
	DATE:
APPROVED: LOUDON COUNTY MAY	YOR
The votes on the question of approval of the follows:  APPROVED:  DISAPPROVED:	his Resolution by the Planning Commission are as
ABSTAINED:	
Princoa & Mellew	
ATTEST: SECRETARY LOUDON COL	UNTY

REGIONAL PLANNING COMMISSION

10-11-24

Dated:

REZONE FROM A-2 (RURAL RESIDENTIAL DISTRICT)
TO A-3 (DEVELOPING AGRICULTURE DISTRICT)
REFERENCED BY LOUDON COUNTY TAX MAP 084, PARCEL 085.00
APPROXIMATELY 1 ACRE ONLY
LOCATED AT 7299 NILES FERRY RD,
LOUDON COUNTY, TN, SITUATED IN THE
3<sup>RD</sup> LEGISLATIVE DISTRICT



RESOLUTION	
------------	--

A RESOLUTION AMENDING THE ZONING MAP OF LOUDON COUNTY, TENNESSEE, PURSUANT TO CHAPTER SEVEN, §13-7-105 OF THE TENNESSEE CODE ANNOTATED, TO REZONE FROM A-1, AGRICULTURE FORESTRY DISTRICT TO A-3, DEVELOPING AGRICULTURE DISTRICT.

APPROXIMATELY 1 ACRE ONLY
LOUDON COUNTY TAX MAP 072, PARCEL 058.08
LOCATED 8475 ERIE RD, LOUDON COUNTY, TN, SITUATED IN THE 4<sup>TH</sup> LEGISLATIVE DISTRICT

WHEREAS, the Loudon County Commission, in accordance with Chapter Seven, §13-7-105 of the <u>Tennessee Code Annotated</u>, may from time to time, amend the number, shape, boundary, area or any regulation of or within any district or districts, or any other provision of any zoning resolution, and

WHEREAS, the Regional Planning Commission has forwarded a recommendation regarding the amendment to the Zoning Map of Loudon County, Tennessee,

WHEREAS, a notice of public hearing and a description of the resolution appeared in, <u>The Daily Edition</u> on <u>October 11, 2024</u> consistent with the provisions of <u>Tennessee Code Annotated</u>, §13-7-105, and

NOW, THEREFORE, BE IT RESOLVED by the Loudon County Commission that the <u>Zoning Map of Loudon County</u>, <u>Tennessee</u> be amended as follows:

Located 8475 Erie Rd, situated in the 4<sup>th</sup> Legislative District, referenced by Tax Map 072, Parcel 058.08 to be rezoned from A-1 (Agriculture Forestry District) to A-3 (Developing Agriculture District). Approximately 1 acre only

BE IT FINALLY RESOLVED, that this Resolution shall take effect immediately, the public welfare requiring it.

ATTEST	LOUDON COUNTY CHAIRMAN
	DATE:
APPROVED: LOUDON COUNTY MAY	OR
The votes on the question of approval of th follows:	is Resolution by the Planning Commission are as
APPROVED:	
disapproved: <u>Ø</u>	
ABSTAINED:	
Panels LMcKew	

ATTEST: SECRETARY LOUDON COUNTY REGIONAL PLANNING COMMISSION

RESOLUTION NO.	
----------------	--

REZONE FROM A-1 (AGRICULTURE FORESTRY DISTRICT)

TO A-3 (DEVELOPING AGRICULTURE DISTRICT). APPROXIMATELY 1 ACRE ONLY
REFERENCED BY LOUDON COUNTY TAX MAP 072, PARCEL 058.08
LOCATED AT 8475 ERIE RD,
LOUDON COUNTY, TN, SITUATED IN THE

4<sup>TH</sup> LEGISLATIVE DISTRICT

